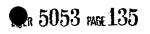

HIGH VOLTAGE TRANSMISSION PERMIT



Date. hh

 $\sqrt{2}$ IN CONSIDERATION of the sum of One Dollar (\$1.00) and other valuable considerations, receipt of which is hereby acknowledged, we hereby grant to THE DETROIT EDISON COMPANY, its successors and assigns, the right to construct, reconstruct, operate and maintain its overhead and **EXCENSION NAMES** for the transmission and distribution of electricity and Company communication facilities, including the necessary towers, **EXCENSION NAMES** for the transmission and distribution of electricity and Company communication facilities, including the necessary towers, **EXCENSION NAMES** for the transmission and distribution of electricity and Company communication facilities, including the necessary towers, **EXCENSION NAMES** for the transmission and distribution of electricity and Company communication facilities, including the necessary towers, **EXCENSION NAMES** for the transmission and distribution of electricity and Company communication facilities, including the necessary towers, **EXCENSION NAMES** for the transmission and distribution of electricity and Company communication facilities, including the necessary towers, **EXCENSION NAMES** for the transmission and distribution of electricity and Company communication facilities, including the necessary towers, **EXCENSION NAMES** for the transmission and distribution of **Electricity and Company communication facilities**, including the necessary towers, **EXCENSION NAMES** for the transmission and distribution of **Electricity and Company communication facilities**, including the necessary towers, **EXCENSION NAMES** for the transmission of **Electricity and Company communication facilities**, including the necessary towers, **Excension of Brandon** County of **Oakland**, State of Michigan, and described as follows: **TWO TOWERS ONLY ON THE FOLLOWING Descue, bes Roperty Rmo**

The East 200 feet of the Southwest 1/4 of the Northwest 1/4 of Section 15, Town 5 North, Range 9 East.



The Billing Charles and the Construction of th

1. It is further understood and agreed that the Company, its successors and assigns, shall also have the right to clear and keep clear of trees the land within said easement, and no buildings or structures shall be erected on or placed within the easement without the written consent of the Company, its successors and assigns.

2. The Company, and its successors and assigns, shall have the right of ingress and egress to and from said easement over ______ Our _____ lands adjoining said easement for the purpose of exercising the right hereby granted.

3. The Company, or its successors and assigns, shall reimburse the undersigned, or <u>their</u> successors and assigns, for all damage to growing crops, buildings or fences caused by its men, trucks and other vehicles and equipment in entering said property for the purposes herein set forth.

Witness: <u>Robert M. Boss</u> <u>Robert M. Boss</u> <u>Laura L. Medlen</u>	(Signed) Line Medlen
Laura L, medien	400 Sashabaw Road
	Ortonville, Michigan
(Accepted) THE DETROIT EDISON COMPANY By A. A. ABame	
WA. L. Kasameyer, Diffector FW Properties and Rights of Way Dept.	
County of ORKLAND SS	
On this lst day of July A.D. 1967, t appeared JESSE D. MEDLEN and ESTHER L. MEDLE	before me, the undersigned, a notary public in and for said county, personally N, his wife
known to me to be the personwho executed the foregoing instrumen	t, and acknowledged the same to be their free act and deed.
My commission expires Nov. 20, 1970	Notary Public Notary Public County, Michigan.
Prepared by: L. G. Hedden 2000 Second Avenue Detroit, Michigan 48226	RETURN TO A 1 KASAAF VR The D to F Reference of the DETROIT, MICHICAN 56.6

R/W PAYMENT TRANSMITTAL AND RECEIPT

AREA CODE 313 TELEPHONE 962-2100

THE DETROIT EDISON COMPANY 2000 Second Avenue

DETROIT, MICHIGAN 48226

July 10, 1967

Jesse D. Medlen and Esther L. Medlen 400 Sashabaw Road Ortonville, Michigan

Dear Sir and Madam:

Enclosed is our check in the amount of **One Thousand Five Hundred and 00/100** (\$1,500.00) ------ Dollars in full and satisfactory payment for the right you granted to us on the ______ Ist _____ day of July _______, 1967, to erect ______ transmission line ________ across your property in ______ Brandon Township ________, County of ______ Oakland ______ and State of Michigan ______ Will you place airs the starshed acrouped starshed across the starshed across

Michigan. Will you please sign the attached copy and return it to us at your earliest convenience.

We would like to take this opportunity to again thank you for your help and cooperation in our efforts to continue improving the quality and dependability of the electric service in this area.

Upon completion of construction of this line, we would appreciate your advising us of any condition caused by our construction crews which has not been taken care of to your satisfaction.

Yours very truly Kan G. Hedden

Properties and Rights of Way Dept.

LGH/gd

Enclosures

Jesse D. Medlen Jesse D. Hedlen

x Esther L. Medlen Esther L. Medlen

Date: JULY 14, 1967

Voucher No. D 1432 CERTIFIED MAIL RETURN RECEIPT REQUESTED

QUEST FOR CHECK	THE DETROIT EDISON	COMPANY			
AY TO(NAME AND ADDRESS)			DATE REQUESTED		
JESSE D. MEDLEN and ESTHER L. MEDLEN			July 3, 1967		
400 Sashabaw Roa			July 6, 1967 -		
Ortonville, Mich	igan		\$1,500.00		
STATE WHAT PAYMENT IS FOR A	dditional payment for purcha	se of easemen			
ACCOUNT NAM		AMOUNT	PREFARED BY		
			L. G. Hedden/gd		
	350 A 623	\$1,500.00	Anna Chanit		
			RECORDED		
			AUDITED		
	Lamar R. Smith	- 310 C 0			
ECK TO BE MAILED L SE	IND CHECK TO Lamal N. Shilli	- 510 0.0.	······································		
MEMORANDUM Purchase requeste	ed by: J. B. Tinetti, Genera	al Engineering			
Location: In the Range	e Southwest 1/4 of Northwest 9 East, Brandon Township, Oa	1/4 of Sectional Additional Additional Additional Country,	on 15, Town 5 North, , Michigan.		
To be used for:	Pontiac-Thetford Corridor				
Consists of: An	easement consisting of 6.101	l acres.			
negot based	easement divides a 120 acre iated on the basis of 75 per on comparable sales in the 24, 1965 ranging between \$45	cent of \$600 area furnishe	.00 per acre. This price		
The original agre additional paymen on the premises.	ement provided for the insta It is in consideration for an	allation of on additional t			

July 1, 1967 Dated.

THE UNDERSIGNED, on the date hereof granted to THE DETROIT EDISON COMPANY, its successors and assigns, a right

of way over land in the Township of Brandon
County of Oakland _____and State of Michigan, described as follows:

The East 200 feet of the Southwest 1/4 of the Northwest 1/4 of Section 15, Town 5 North, Range 9 East.

herein stated shall be made before actual line construction is commenced in said right of way.

The right to receive the sum herein stated shall be personal to the undersigned grantors of said right of way and shall not pass with a conveyance of the premises which are subject to the right of way herein referred to. The right to receive said sum shall not pass from the undersigned except after an assignment of the right to receive said sum has been made and actual notice of said assignment has been received by THE DETROIT EDISON COMPANY in writing.

(signed)

Medlen sther L.

(ACCEPTED)

THE DETROIT EDISON COMPANY The s

PECORDED REGHT OF WAY NO. 2390

لمرشيط



INTERDEPARTMENT CORRESPONDENCE Properties and Rights of Way Department

July 20, 1967

MEMORANDUM TO:

MR. EIDRED H. SCOTT Senior Vice President and Controller 520 General Offices

Subject: Right of Way Easement - The Detroit Edison Company Work Order 350 A 623. Part of Parcel No. 63, Pontiac-Thetford Cerridor, Branden Township, Oakland County, Michigan. Survey Sketch No. 5MS 975-6.

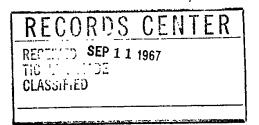
Attached for the Records Center are additional papers in connection with the purchase of the above Easement.

The Easement was purchased from Jesse D. Medlen and Esther L. Medlen by agreement dated July 1, 1967. This purchase was to provide for the installation of an additional tower on the premises. The total additional price was \$1,500.00.

The purchase was negotiated by Robert M. Boss, Real Estate Representative.

Supervisor of Real Estate

	REFERSED TO	Mr. A. Mr. G. Mr. H.	A. G. H. J.	L. R. J. B.	Kasameyer Keast Pinales Tinetti
-		EF.	4.	5.	Wenger
		1			



RECORDED RIGHT OF WAY

NO. 023908 09