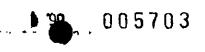


## Real Estate and Rights of Way Underground Right of Way Agreement



LIBER 11221 PG 241

11/7	, 1989

For good and valuable consideration of system betterment, the undersigned hereby grant and convey to THE DETROIT EDISON COMPANY, a Michigan corporation of 2000 Second Avenue, Detroit, Michigan, hereinafter referred to as "EDISON", the right to construct, reconstruct, modify, add to, operate and maintain underground line facilities consisting of poles, conduits, wires, cables, manholes, transformers and accessories required to provide electric services in, under, upon, over and across property located in the City of Troy, County of Oakland, State of Michigan, further described as follows:

Lot 33 of Supervisor's Plat No. 10, being in part of the East 1/2 of the Northeast 1/4 of Section 27, T2N, R11E, described as beginning at the Southeast corner of Lot 33, thence North 13°37'30" East 153.31 ft., thence North 88°18'30" West 251.71 ft., thence South 01°41'30" West, 150.00 ft., thence South 88°18'30" East 220 ft. to the point of beginning.

Sidwell No. 20-08-276-004

E#92 REG/DEEDS PAID
As shown on the attached drawing Ø-9666 which is made a part hereoft JAN.10\*90 11:56AM
1299 MISC 9.00

The right of way is ten (10) ft. in width.

The rights hereby granted include the right of access to and from the right of way and the right to trim, cut down or otherwise control trees, brush or roots of any kind either within the right of way or on property adjoining the right of way which in the opinion of the EDISON interferes with the construction or operation of the line facilities. It is expressly understood and agreed that EDISON shall, at no time, trim or cut down any trees unless, in the EDISON'S opinion, it is absolutely necessary to do so. EDISON shall restore premises to its original condition or as near as can be in the event of damages caused by its employes, contractors, vehicles and equipment entering premises for the purposes set forth herein.

No buildings or structures are to be placed within said right of way herein granted without the written consent of EDISON.

This grant is declared to be binding upon the heirs, successors, lessees, licensees and assigns of the parties hereto.

IN WITNESS WHEREOF, the undersigned have hereunto set their hand(s) on the date of this agreement.

EC01	Witnesses:	Grantors:	
	Bumousta I. BARNOUSKI, Vje.,  Th. Orogana.  M. DRO GOST	B & H Land Company A Michigan Co-Partnership  John R. Barnowski, Co-Partner	<b>9</b>
Prepared by:	Gerald S. Misiak/vkc The Detroit Edison Company 30400 Telegraph Road, Suite 277	Address: 2501 Rochester Court Troy, Michigan 48083	

0.K. - RR

APPROVED AS TO FORM 11/2/189 DATE
LEGAL DEPARTMENT PAYER

Birmingham, Mi 48010

LIBER 11221 PD 242

State of Michigan

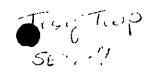
County of OAKLAND

My Commission Expires: macch 14, 1990

JOSIAH RICHARD Notary Public, OAKLANd

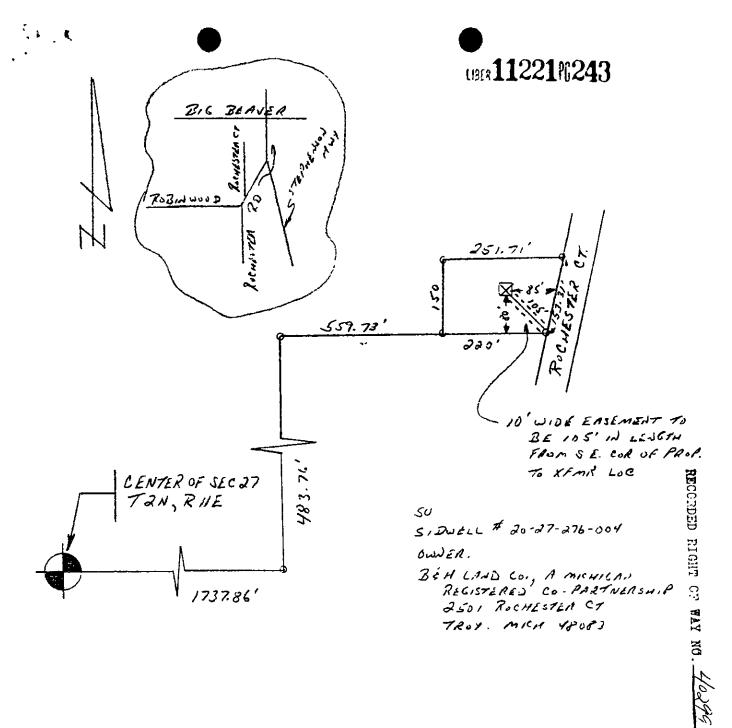
County, Michigan

RECORDED RICHT OF WAY NO ....



PLEASE SECURE RIGHT OF WAY AS FOLLOWS.

	DATE 70 - 23 - 49
LOCATION 2501 ROCHESTER CT.	APPLICATION NO. U-9666
	DEPT ORDER NO A- 64817
CITY OR VILLAGE TROY	0 F. W NO
TOWNSHIP COUNTY OAKLAND	BUDGET ITEM NO.
DATE BY WHICH RIGHT OF WAY IS WANTED	INQUIRY NO.
THIS R/W IS 101 % OF TOTAL PROJECT NO ACCUM%.	JOINT RIGHT OF YES NO
NOTE: Identify on print or sketch the subdivisions as to section location and liber and page.	
KIND AND DESCRIPTION OF RIGHT OF WAY REQUESTED R/W FOR U, C. PRI	FEEDEN TO
CONTINUE LOOP OF PFHI- 2818	
	<b>R C</b>
	RECORDE
PURPOSE OF RIGHT OF WAY TO RECORD 10' EASEMENT I	-
U.G. SERVICE TO CUST	CHT
D. d. SERVICE 13 COST	
11	
SIGNED & Wither The	
OFFICE	S P. DEPARTMENT
REPORT OF REAL ESTATE AND RIGHTS OF WA	AY DEPT.
Recordable underground right of way obtained as requested per	attached
drawing. Contacts made by Gerald S. Misiak, Representative; R	eal Estate, Rights of Way and
Claims; Oakland Division.	
PERMITS IN RECORD CENTER 1 R.E. & R/W DEPT. FILE1 G	RANTOR&H Land Co.
NO. OF PERMITS 1 NO. OF STRUCTURES NO. OF MILE	
DATE December 6, 1989 SIGNED SAMES D. McDonald, S	mald
Ames D. McDonald, S	r. Kepresentative



EXIST D.E. CO. POLE  PROPOSED POLE  EXIST ANCHOR  PROPOSED ANCHOR  TREE  120/240 VOLT LINE  TROY  OAKLAND  E/2N  TOWN  RANGE  1 2 N  II E  PROJECT NAME  TEL ENGR & DIST.	A TWP SECT NO DEPT. ORDER NO.    1/4 Sec 27     DINT R/W REQUIRED   R/W NO.    YES   NO   0 PROJ. OR PART NO.
EXIST ANCHOR  PROPOSED ANCHOR  TREE  120/240 VOLT LINE    -322-386	YES NO \ U-96 € 6
PROPOSED ANCHOR  TREE  CIRCUIT	PROJ. OR PART NO
120/240 VOLT LINE D.C. 8224 MAUNE	
======================================	O.F.W. S.O. OR PE. NO.
4800 VOLT LINE REASON OF PERSENENT FOR EXTENSION OF PE	BUOGET ITEM NO.
13,200 VOLT LINE PLANNER	N. 7.5. 10-23-89