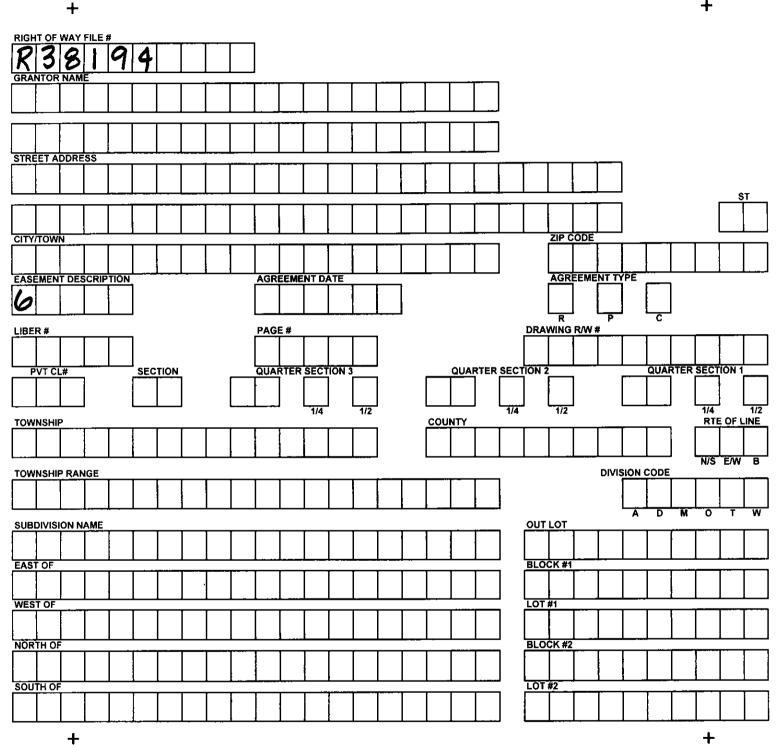

+



•	
Detroit	
Edison	





	JANUARY 11 TH , 19 88	
DETROIT EDISON COMPANY, a Michigan corpora referred to as "EDISON," the right to construct, r line facilities consisting of poles, conduits, wires, ca electric service in, under, upon and across prope Troy, County of		fter und vide of
described as:		
the S.E. $\frac{1}{4}$ of S.E. $\frac{1}{4}$ of Section 14, T2N to the plat thereof as recorded in Libe Except the S. 27 feet of Lot 3 thereof	of "Supervisor's Plat No. 18" of the S. ½ of , R11E, Oakland County, Michigan, according r 6 of plats, Page 48 of Oakland County Records which was deeded to the City of Troy for right-	
of-way purposes.	$\sqrt{2}$	
Sidwell #20-14-426-026		~1
$\overline{2}$	B#92 REG./DEEDS PAID 0001 MAR.23/88 11:55AM 9917 MISC 11.00	RECORDED RICHT OF WAY ]
as shown on the attached drawing <u>R/W #Ø-8</u> The right of way is <u>seven (7) &amp; SIX (6)</u>	909 which is made a part hereof	NO. 38174

The rights hereby granted include the right of access to and from the rights of way and the right to trim, cut down or otherwise control trees, brush or roots of any kind either within the right of way or on property adjoining the right of way which in the opinion of EDISON interferes with the construction or operation of the line facilities. It is expressly understood and agreed that EDISON shall, at no time, trim or cut down any trees unless, in EDISON'S opinion, it is absolutely necessary to do so EDISON shall restore premises to its original condition or as near as can be in the event of damages caused by its employes, contractors, vehicles and equipment entering premises for the purposes set forth herein.

No buildings or structures are to be placed within said right of way herein granted without the written consent of EDISON.

This grant is declared to be binding upon the heirs, successors, lessees, licensees and assigns of the parties hereto.

IN WITNESS WHEREOF the undersigned have hereunto set their hand(s) on the date of this agreement.

Grantors: Vitnesses: " M.O Husain Hamzavi, M.D. AHMAD hzavi, his wife 100 C. George Williams The Detroit Edison Company Prepared by: Address: 30400 Telegraph Rd., Suite 264 Birmingham, MI 48010 831 Hidden Pine Road Jecor Bloomfield Hills, MT 48013 26 963 6114 5 86 CS (Dc UG. ) t. Cum



State of Michigan ) ) County of Oakland )

.

) ) SS: )

On this 11th day of January, 1988, the foregoing instrument was acknowledged before me, a notary public in and for said county, by S. L. Husain Hamzavi, M.D. and Aquela Hamzavi, his wife.

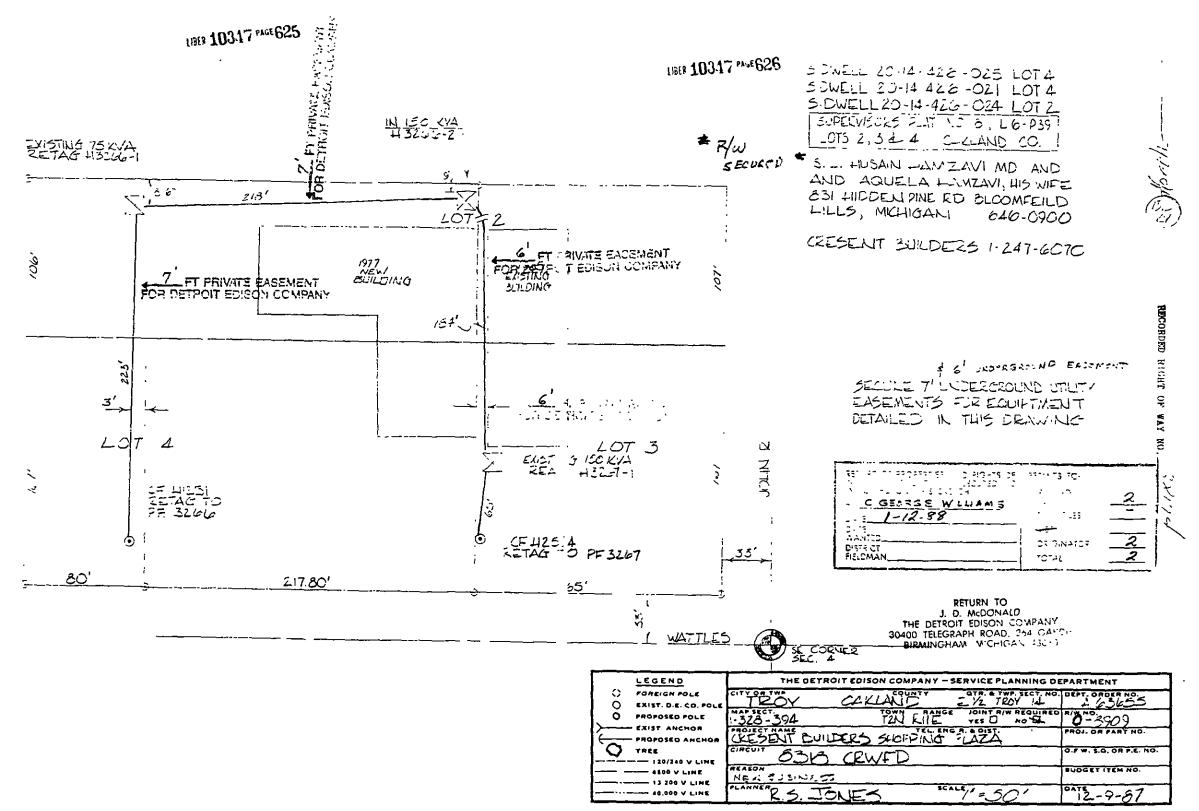
My Commission Expires: December 2, 1991

ena

C. GEORGE WILLIAMS Notary Public, Oakland County, M My Commission Expires Dec. 2, 1991

C. George Williams, Notary Public, Oakland County, Michigan

BY LEASE SECURE RIGHT OF WAY AS FOLLOWS.       Date 12-9:87         COND       COULT OF WAY AS FOLLOWS.         Control Coult C of WAYTES & DHAT R       Application to 0:8909         Date 12-9:87       Deter oncenno 44:3455         Control Coult C of WATTLES & DHAT R       Application to 0:8909         Date 12:9:87       Deter oncenno 44:3455         Conversity C Coult C of WATTLES & DHAT R       BUDGET ITEM NO         Township TROY       Country CALLAND         Date BUY WHICH RIGHT OF WAY IS WANTED 12:51-81       HOUHARD OF         THUS NIM IS 100       5 of Total PROJECT NO       ACCUM       S. WHIT REDUCE         NOTE: Identify on print or sketch the subdivisions as to section location and liber and page.       NO       NO         RUB AND DESCRIPTION OF MICH OF WAY REQUERED SELLPE 7' UNDERGROUD UTILITY EASTHEAD       NO         FOR       PER 32491 & EF, 32490       S         BUBORT OF WAY LEW DUSTLES - SEE SLETCH.       B         BUBORT OF WAY LEW DUSTLES - SEE SLETCH.       B         REPORT OF REAL ESTATE AND FINISTIS OF WAY DEPT.       REPORT OF REAL ESTATE AND FINISTIS OF WAY DEPT.         RECORD OF MICHT OF WAY LEW DUSTLES.       OTRATINGT         Contacts made by C. George Williams, Representative; Real Estate, Rights of Way 4       Claims; Oakland Division         Claims; Oakland Division       NO OF STRUCTURE	PLEASE SECURE RIGHT OF WAY AS FOLLOWS.	DATE <u>12-9-87</u> APPLICATION NO. 0-89		
PLEASE SECURE RIGHT OF WAY AS FOLLOWS.  DATE	PLEASE SECURE RIGHT OF WAY AS FOLLOWS.	DATE <u>12-9-87</u> APPLICATION NO. 0-89		
DATE 12-9-87         CONTRELIES & JOHNIR         DEFENDENCE OF WATTELES & JOHNIR         OUNTY OMULANCE TROP         OUNTY OMULANCE TROP         OUNTY OMULANCE TROP         OUNTE IGNITY OF WAY IS WATTED / 2: 52/2         THE BUDGET ITOM OF WAY IS WATTED / 2: 52/2         OUNTE IGNITY OF WAY REQUESTED         OUNTE IGNITY OF WAY REQUESTED         OUNTE IGNITY OF WAY REQUESTED         FUNDENCE OF MIGHT OF WAY BEEN         REPORT OF REAL ESTATE AND RIGHTS OF WAY DEFT.         REPORT OF REAL ESTATE AND RIGHTS OF WAY DEFT.         RECORD OF OF COLSPAN DEFT.         RECORD OF OF COLSPAN DEFT.         RECORD OF OF TRUE 1         OUNTED OF WAY DEFT.         RECORD OF OF TRUE 1         OUNCOF STRUCTURES         <		APPLICATION NO. 0-89		
(WW)       COULER OF WATTLES & JOHNIR       APPLICATION NO. OC909         DEFT ORDER NO AU3055       DEFT ORDER NO AU3055         CITY ORDELLOSE TROY       O.F.W. NO         TOWNENIP TROY       COUNTY OMILLAND         BUDGET ITEM NO.       BUDGET ITEM NO.         DATE BY WHICH RIGHT OF WAY IS WANTED (25)-87       INCOURTY OMILLAND         THIS R/W IS (20) % OF TOTAL PROJECT NO.       ACCUM.         NOTE: Identity on print or exacts the subdivisions as to section location and liber and page.       NO         NOTE: Identity on print or exact recovery of way recoverstop.       SCUPE 7' UNDERGROUND UTIUTY EASCHENT         FOR       PF 32107 & PF. 32100       SCUPE 7' UNDERGROUND UTIUTY EASCHENT         FOR       PF 32107 & PF. 32100       SCUPE 7' UNDERGROUND UTIUTY EASCHENT         FOR       PF 32107 & PF. 32100       SCUPE 7' UNDERGROUND UTIUTY EASCHENT         FOR       PF. 32107 & PF. 32100       SCUPE 5' SKETCH .         SCONED       OFFICE       SCHARTERT         REPORT OF REAL ESTATE AND RIGHTS OF WAY DEPT.       SCHARTERT         RECORDADLE UNDERGROUND TIGHT OF WAY DEPT.       SCHARTERT         RECORDADLE DY C. GEORGE WILLIAMS, REPRESENTATIVE; Real Estate, Rights of Way &       IND         Claims; Oakland Division       SCHARTER HARDERY, FILE 2       GRANTOR HARDERY         NO. OF PENUTS IN RECORD	(NW) CORNER OF WATTLES & JOHN R	APPLICATION NO. 0-89	100	
DEFT ORDER NO. 463655 CITY ORDER NO. 463655 CITY ORDER NO. 463655 CITY ORDERING TROY TOWNSHIP TROY COUNTY OMILAD BUDGETITEM NO. DATE BY WHICH RIGHT OF WAY IS WANTED /2-3/-87 THIS N/W IS 100 S TOTAL PROJECT NO. NOTE: Identify on print or way resolutions as to section location and liber and page. KIND AND DESCRIPTION OF MIGHT OF WAY REQUESTED SELVEE 7' UNDERGROUND UTILITY EASEMENT FOR PF 32167 & PF 32160 PURPOSE OF NIGHT OF WAY NEW BUSIESS - SEE SKETCH. B SHOWED DATE: UNDERGROUND UTILITY EASEMENT FOR PF 32167 & PF 32160 SHOWED DATE: SKETCH. B SHOWED DATE: SKETCH. B SHOWED DATE: SKETCH. B SHOWED DATE: SKETCH. CONTACTS MAY NEW WAY NEW WAY SKEW BUSIESS - SEE SKETCH. B SHOWED DATE: SKETCH. B SHOWED DATE: SKETCH. B SHOWED DATE: SKETCH. CONTACTS BALESTATE AND RIGHTS OF WAY DEPT. REFORT OF REALESTATE AND RIGHTS OF WA	LOCATION CONCERC OF THE COURTY		しょ	
CITY GAULLAGE TEON OF THE TO AN IS WANTED 12:31-32 INQUIRY NO. TOWNSHIP TROY OF WAY IS WANTED 12:31-32 INQUIRY NO. DATE BY WHICH RIGHT OF WAY IS WANTED 12:31-32 INQUIRY NO. THIS R/W IS 120 % OF TOTAL PROJECT NO. ACCUM. %. WAY RECUIRED YES IN NO NOTE: Identify on print or skeltch the subdivisions as to section location and liber and page. KIND AND DESCRIPTION OF BIGHT OF WAY REQUESTED. SELFEE 7' UNDERGLOUND UTILITY. EASE HENT FOR PF 3247 & PF 32400 PURPOSE OF RIGHT OF WAY NEW DUSTILESS - SEE SLETCH. PURPOSE OF RIGHT OF WAY NEW DUSTILESS - SEE SLETCH. THE REPORT OF REAL ESTATE AND RIGHTS OF WAY DEFT. REPORT OF REAL ESTATE AND RIGHTS OF WAY DEFT. RECORDABLE UNDERGROUND TIGHT OF WAY Obtained as requested per attached drawing. CONTACTS made by C. George Williams, Representative; Real Estate, Rights of Way 6 Claims; Oakland Division PERMITS IN RECORD CENTER. 2 NO. OF PERMITS 2 NO. OF STRUCTURES NO. OF STRUCTURES OF NO. OF PERMITS TOMET 0 NO. OF PERMITS 2 NO. OF STRUCTURES NO. OF STRUCTURES PERMITS TOMET 0 NO. OF PERMITS 2 NO. OF STRUCTURES NO. OF STRUCTURES PERMITS TOMET 0				
DURTY DALLAND       BUDDET ITEM NO				
DATE BY WHICH RIGHT OF WAY IS WANTED 12-31-87 THIS RAW IS 100 % OF TOTAL PROJECT NOACCUM%. WAY REQUINED YES D NO NOTE: Identify on print or sketch the subdivisions as to section location and liber and page. KIND AND DESCRIPTION OF RIGHT OF WAY REQUESTED SELPEE 7' UNDERGROUND UTILITY EASEMENT FOR TF 32407 & RF. 32406 FURPOSE OF RIGHT OF WAY KEW DUS/KJE35 - SEE SLETCH. B B B B B B B B B B B B B				
THIS R.W. 19. 100_ % OF TOTAL PROJECT NO		BUDGET ITEM NO		
NOTE: Identify on print or skatch the subdivisions as to section location and liber and page.          RIND AND DESCRIPTION OF BIGHT OF WAY REQUESTED       SECURE       7' UNDERGROUND UTILITY EASE HENT         FOR       PF. 3247 & PF. 3246       B         PURPOSE OF RIGHT OF WAY NEW       DUS/RJE35 - SEE       SKETCH.         B       B       B         PURPOSE OF RIGHT OF WAY NEW       DUS/RJE35 - SEE       SKETCH.         B       B       B         B       B       B         B       B       B         B       B       B         B       B       B         B       B       B         B       B       B         B       B       B         B       B       B         B       B       B         B       B       B         B       B       B         B       B       B         B       B       B         B       B       B         B       B       B         B       B       B         B       B       B         B       B       B         Contacts       B       B	DATE BY WHICH RIGHT OF WAY IS WANTED 12-31-87			
KIND AND DEECRIPTION OF HIGHT OF WAY REQUESTED SELVEE 7' UNDERGROUND UTILITY EASCHENT         FOR PF 32407 & PF 32400         PURPOSE OF NIGHT OF WAY NEW DUS/LIESS - SEE SKETCH.         OFFICE         PURPOSE OF NIGHT OF WAY NEW DUS/LIESS - SEE SKETCH.         OFFICE         OFFICE         DEPARTMENT         REPORT OF REAL ESTATE AND RIGHTS OF WAY DEPT.         RECORD OF MICH DIVISION         Contacts made by C. George Williams, Representative; Real Estate, Rights of Way &         Claims; Cakland Division         OF STRUCTURES         NO. OF PERMITS 1M RECORD CENTER         PERMITS IN RECORD CENTER         NO. OF STRUCTURES	THIS R/W IS 100 % OF TOTAL PROJECT NO ACCUM%	JOINT RIGHT OF WAY REQUIRED YE	S NO	
FOR       PF 32407 & PF. 32404         PUNPOSE OF NIGHT OF WAY NEW DUSINESS - SEE SKETCH.       PR         PUNPOSE OF NIGHT OF WAY NEW DUSINESS - SEE SKETCH.       PR         OF       OF         OF       OF         PUNPOSE OF NIGHT OF WAY NEW DUSINESS - SEE SKETCH.       PR         OF       OF         OF       OF         OF       OF         PUNPOSE OF NIGHT OF WAY NEW DUSINESS       OF         OF       OF         PERMITS OF NATURATION       PR         REPORT OF REAL ESTATE AND RIGHTS OF WAY DEPT.       OF         Recordable underground right of way obtained as requested per attached drawing.       OF         Contacts made by C. George Williams, Representative; Real Estate, Rights of Way &       Claims; Oakland Division         OF       O       O         PERMITS IN RECORD CENTER       2       GRANTOR         NO. OF FERMITS       1       O         NO. OF FERMITS       0       OF STRUCTURES       NO. OF STRUCTURES	NOTE: Identify on print or sketch the subdivisions as to section location and liber and page			
FOR       PF 32407 & PF. 32404         PUNPOSE OF NIGHT OF WAY NEW DUSINESS - SEE SKETCH.       PR         PUNPOSE OF NIGHT OF WAY NEW DUSINESS - SEE SKETCH.       PR         OF       OF         OF       OF         PUNPOSE OF NIGHT OF WAY NEW DUSINESS - SEE SKETCH.       PR         OF       OF         OF       OF         OF       OF         PUNPOSE OF NIGHT OF WAY NEW DUSINESS       OF         OF       OF         PERMITS OF NATURATION       PR         REPORT OF REAL ESTATE AND RIGHTS OF WAY DEPT.       OF         Recordable underground right of way obtained as requested per attached drawing.       OF         Contacts made by C. George Williams, Representative; Real Estate, Rights of Way &       Claims; Oakland Division         OF       O       O         PERMITS IN RECORD CENTER       2       GRANTOR         NO. OF FERMITS       1       O         NO. OF FERMITS       0       OF STRUCTURES       NO. OF STRUCTURES	KIND AND DESCRIPTION OF RIGHT OF WAY REQUESTED SELURE 7' UNDERG	ROUND UTILITY EA	SE HENT	
PURPOSE OF RIGHT OF WAY NEW DUS/LIESS - SEE SKETCH.				
SIGNED       OFFICE       DEFARTMENT         REPORT OF REAL ESTATE AND RIGHTS OF WAY DEPT.         REPORT OF REAL ESTATE AND RIGHTS OF WAY DEPT.         RECordable underground right of way obtained as requested per attached drawing.         Contacts made by C. George Williams, Representative; Real Estate, Rights of Way &         Claims; Oakland Division         R.E. & R/W DEPT. FILE _2         GRANTOR         Hamzavi         NO. OF STRUCTURES         NO. OF MILES PERMITS TO MBT				
SIGNED       OFFICE       DEPARTMENT         OFFICE       DEPARTMENT         REPORT OF REAL ESTATE AND RIGHTS OF WAY DEPT.         Recordable underground right of way obtained as requested per attached drawing.         Contacts made by C. George Williams, Representative; Real Estate, Rights of Way &         Claims; Oakland Division         PERMITS IN RECORD CENTER       2         Record center       2         NO. OF PERMITS       2         NO. OF STRUCTURES       NO. OF MILES         PERMITS TO MBT       0				
SIGNED David J.		<u> </u>	CO	
IGNED         OFFICE         OFFICE <td co<="" td=""><td>PURPOSE OF RIGHT OF WAY NEW BUSINESS - SEE SKETCH</td><td><u> </u></td><td></td></td>	<td>PURPOSE OF RIGHT OF WAY NEW BUSINESS - SEE SKETCH</td> <td><u> </u></td> <td></td>	PURPOSE OF RIGHT OF WAY NEW BUSINESS - SEE SKETCH	<u> </u>	
SIGNED       Oursel       Junch       Signed         DEFAULTS       DEFAULTURES			R	
SIGNED Darial Substants         OFFICE         DEPARTMENT         REPORT OF REAL ESTATE AND RIGHTS OF WAY DEPT.         Recordable underground right of way obtained as requested per attached drawing.         Contacts made by C. George Williams, Representative; Real Estate, Rights of Way &         Claims; Oakland Division         R.E. & R/W DEPT. FILE 2         GRANIOR Hamzavi         PERMITS IN RECORD CENTER         2       NO. OF PERMITS       NO. OF MILES       PERMITS TO MET       0	•			
SIGNED		- <i>An</i>		
REPORT OF REAL ESTATE AND RIGHTS OF WAY DEPT.         Recordable underground right of way obtained as requested per attached drawing.         Contacts made by C. George Williams, Representative; Real Estate, Rights of Way &         Claims; Oakland Division         PERMITS IN RECORD CENTER2         R.E. & R/W DEPT, FILE _2         RANIOR Hamzavi         NO. OF PERMITS         NO. OF STRUCTURES         NO. OF MILES	SIGNED Janal	Durlos		
REPORT OF REAL ESTATE AND RIGHTS OF WAY DEPT.         Recordable underground right of way obtained as requested per attached drawing.         Contacts made by C. George Williams, Representative; Real Estate, Rights of Way &         Claims; Oakland Division         PERMITS IN RECORD CENTER2         R.E. & R/W DEPT, FILE _2         RANTOR Hamzavi         NO. OF PERMITS         NO. OF STRUCTURES			Q	
Recordable underground right of way obtained as requested per attached drawing.         Contacts made by C. George Williams, Representative; Real Estate, Rights of Way &         Claims; Oakland Division         PERMITS IN RECORD CENTER       2         R.E. & R/W DEPT, FILE       2         NO. OF PERMITS       2         NO. OF PERMITS       0				
Contacts made by C. George Williams, Representative; Real Estate, Rights of Way & Claims; Oakland Division  PERMITS IN RECORD CENTER		-	1. L	
Claims; Oakland Division			t*	
PERMITS IN RECORD CENTER		Distate, Rights Of Way	<u> </u>	
PERMITS IN RECORD CENTER			0	
PERMITS IN RECORD CENTER				
PERMITS IN RECORD CENTER			(	
PERMITS IN RECORD CENTER				
2 NO. OF PERMITS NO. OF STRUCTURES NO. OF MILES PERMITS TO MBT	PERMITS IN RECORD CENTERR.E. & R/W DEPT. FILE	GRANIOR Hamzavi		
NO. OF PERMITS PERMITS IND. OF STRUCTURES NO. OF NICES PERMITS IONOT	2		0	
			\$l`	



DE FORM 943-1017 (PL 160 PTG. 11-82F