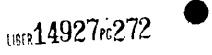
SUP SUPPLEMENTAL INPUT SHEET DETROIT EDISON

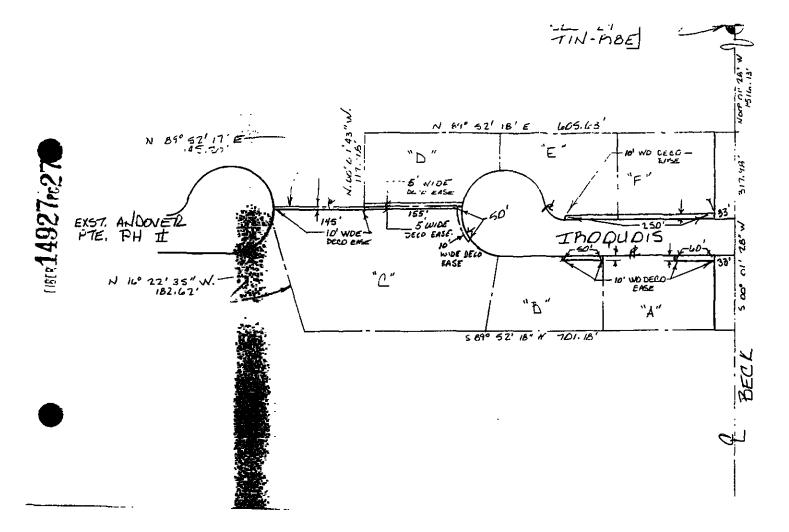
+			+
RIGHT OF WAY FILE #			
R46266			
GRANTOR NAME			
STREET ADDRESS			
			ST
CITY/TOWN		ZIP COD	
EASEMENT DESCRIPTION	AGREEMENT DATE	AGREEN	IENT TYPE
5			
LIBER#	PAGE#	R DRAW <u>ING</u> R/M	P C / C / C / C / C / C / C / C / C / C
PVT CL# SECTION	QUARTER SECTION 3	QUARTER SECTION 2	QUARTER SECTION 1
TOWNSHIP	1/4 1/2	COUNTY	1/4 1/2
TOWNSTAFF TO THE TOWNSTAFF		COUNTY	RTE OF LINE
			N/S E/W B
TOWNSHIP RANGE			DIVISION CODE
SUBDIVISION NAME		OUT LOT	A D M O T W
EAST OF		BLOCK #1	<u> </u>
1			
WEST OF		LOT#1	
NORTH OF		BLOCK #2	
SOUTH OF		LOT#2	┍╹┈╏┈╏┈╏┈╏╸╏
		<u> </u>	· · · · · · · · · · · · · · · · · · ·






UNDERGROUND EASEMENT (RIGHT OF WAY) NO. R-9401902-01

On, 1994, for the consideration of system bett underground easement ("Right of Way") in, on and across a part of Gr				
"Grantor" is:	\$ 9.00 MISCELLANEOUS RECORDING			
Lawrence E. Santos and Maria A. Santos, Husband and Wife,	\$ 2.00 REMONUMENTATION			
46222 Fonner Court, Northville, Michigan 48167,	23 AUG 94 1:37 P.N. RECEIPT# 1508			
"Grantee" is:	PAID RECORDED - CAKLAND COLVEY			
The Detroit Edison Company, a Michigan Corporation, 2000 Second A Michigan Bell Telephone, a Michigan corporation, 444 Michigan Ave.	venue, Detroit, Michigan 48226N, CLERX/REGISTER OF AEELS			
Metrovision of Oakland County, a Michigan corporation, 37635 Enterg				
"Grantor's Land" is in the City of Novi, Oakland County, described as:				
A part of the Northeast one-quarter (1/4), Section 29, Town 1 North, I more particularly described as commencing at the East one-quarter (1/4 806.73 feet, along the East line of said Section 29 and the centerline of	Range 8 East, City of Novi, Oakland County, Michigan; corner of said Section 29; thence North 00°10'28" East, East, Eack Road, to the point of beginning; thence South			
89°52'18" West, 701.18 feet; thence North 16°22'35" West, 182.62 fe				
having a radius of 70.00 feet, a central angle of 20°27'59", and a chore				
feet; thence North 89°52'17" East, 145.20 feet; thence North 00°07'43	· ·			
605.63 feet, to the East line of said Section 29 and the centerline of said Section 20 and the centerline of said Book B				
along the East line of said Section 29 and the centerline of said Beck Road, to the point of beginning. All of the above containing 217.433 square feet or 4.992 acres, more or less, Oakland County Records. (Sidwell No. 22-29-226-015, part of) (Sidwell No. 22-29-226-020 and 22-29-226-021), $22-29-2240-032$, $22-29-2240-033$, $22-29-2240-033$				
The "Right of Way Area" is a part of Grantor's 1	and and is described as:			
See attached Appendix "A". The Right-of-Way is Five (5) and Ten (10)				
1. Purpose: The purpose of this Right of Way is to construct, reconstructive line facilities consisting of poles, guys, anchors, wires, manholes	, conduits, pipes, cables, transformers and accessories.			
2. Access: Grantee has the right of access to and from the Right of Wa				
3. Buildings or other Permanent Structures: No buildings or other p	permanent structures shall be placed in the Right of Way			
Area without Grantee's prior written consent.				
4. Excavation: As required by Public Act 53 of 1974, MISS DIG must the Right of Way Area.	t)			
5. Trees, Bushes, Branches, Roots, Structures and Fences: Grantee				
trees, busines, branches and roots in the Right of Way Area (or that could grow into the Right of Way Area) and remove				
structures and fences in the Right of Way Area that Grantee believes could interfere with the safe and reliable construction,				
operation and maintenance of Grantee's facilities. No trees, plant life,				
within 8 feet of the front door and within 2 feet of the other sides of transformers and switching cabinet enclosures. Grantee				
shall not be responsible to Grantor for damages to or removal of trees,	plant life, structures and fences placed in front of			
transformer doors.	1.			
6. Restoration: If Grantee's employees, contractors, vehicles or equip	ment damage Grantor's Land while entering Grantor's			
Land for the purposes stated in this Right of Way, then Grantee shall recondition.				
7 Successors: This Right of Way runs with the land and binds and ben licensees and assigns.	ents Grantor's and Grantee's successors, lessees,			
noonsees and assigns.				
Witnesses:(type or print name below signature)	rantor: type or print name below signature)			
James D. Ml Donald	The Sure & The			
(JAMES Dy McDONALIS	iwrence E. Santos			
annie Brimmett	marla a. Seita			
	arla A. Santos			
Acknowledged before me in County, Michi	gan, on,1994			
by Lawrence E. Santos and Marla A. Santos, Husband and Wife. Notary's StampNotary's Si	gnature Janes D. McDonald			
(Notary's name, county and date commission expires)				
Prepared by and Return to: James D. McDonald, 30400 Telegraph Roa JAMES D. McDONALD	d, Sutte-210, Birmingham, Michigan 48025/kad			
Notory Public, Oakland County, MI	O.KS.R.			
My Commission Expires April 24, 1995	A'IV' -9'L'			





LEGEND	THE DETROIT EDISON COMPANY - SERVICE PLANNING DEPARTMENT		
() FOREIGN POLE	NOVI DAVIAND NE NOW 29	A CORDER NO.	
O EXIST. D.E. CO. POLE	MAP SECT 1-260 TOWN RANGE JOINT R/W REQUIRED	P-1401902-01	
EXIST. ANCHOR	SOUTH PADOFIC THEY ADON	PROJ. OR PART NO.	
TREE	CIRCUIT BEZZ CODY 13.2 LV	O.F.W. S.O. OR P.E. HO.	
	REASON	BUDGET ITEM NO.	
	PLANNER AA SCALE //	DATE OF GA	
24,500 V CINE	P. EUPPEL 1-100'	104- LL-74	