
HIGH VOLTAGE TRANSMISSION PERMIT

LIBER 4082 PAGE 20

4 IN CONSIDERATION of the sum of One Dollar (\$1.00) and other valuable considerations, receipt of which is hereby acknowledged, We hereby grant to THE DETROIT EDISON COMPANY, its successors and assigns, the right to construct, reconstruct, operate and maintain its overhead and underground lines for the transmission and distribution of electricity and Company communication facilities, including the necessary towers, poles, H-frames, conduits, cables, manholes, fixtures, wires and equipment, upon, over, along and under a strip of land_200_feet in width and being the City of Wixom Oakland a part of lands situated in_ _County of_ State of Michigan, and described as follows:

Date

The East 330 feet of the Southeast 1/4 of the Southwest 1/4, except for that part lying Northerly of the Southerly line of relocation of U.S. 16 Highway, Section 8, Town 1 North, Range 8 East.



The exact location and description of said easement shall be determined to be <u>100</u> feet on each side of a center line to be established by a survey of said land to be made by the grantee on or before the <u>2c</u> day of <u>CC70BCR</u>, <u>1960</u>. The location and route of the lines, conduits and related facilities as herein stated shall be within the width of the easement as finally determined. A description of said center line, as established by the survey, shall be recorded in the office of the Register of Deeds and thereafter, except for the right of ingress and egress, the rights hereby granted shall apply only to that portion of the land herein described over which the easement as finally determined extends. The right to enter upon said lands for the purpose of making such survey is hereby granted.


1. It is further understood and agreed that the Company, its successors and assigns, shall also have the right to clear and keep clear of trees the land within said easement, and no buildings or structures shall be erected on or placed within the easement without the writton consent of the Company, its successors and assigns.

2. The Company, and its successors and assigns, shall have the right of ingress and egress to and from said easement over____ our lands adjoining said easement for the purpose of exercising the right hereby granted.

3. The Company, or its successors and assigns, shall reimburse the undersigned, or_ our _successors and assigns, for all damage to growing crops, buildings or fences caused by its men, trucks and other vehicles and equipment in entering said property for the purposes herein set forth.

Witness (Signed) hompson Thomas H. Beagan Thompson unted) THE DETROIT EDISON COMPANY RICHARD H. TAYLOR, DIRECTOR REAL ESTATE AND RIGHTS-OF-WAY DEPARTMENT STATE OF MICHIGAN SS County of OAKL On this 20 day of APRIL A.D. 1960, before me, the undersigned, a notary public in and for said county, perso JOHN J. THOMPSON AND JANE G. THOMPSON, HIS appeared_ WIFE. IGHT known to me to be the person S_who executed the foregoing instrument, and acknowledged the same to be THEIR free act and deed. WAY Thomas H. Beagan My commission expires -:6 Notary Public, 1.Ciny County, Michigan, g RSTURN το RICHARD H. TAMUR The Berout Edison Company GRANNS RIVERS ON SECOND AVENUE BETROIT 16, MICHIGAN





AFFIDAVIT

STATE OF MICHIGAN	> SS.
COUNTY OF	
George R. Keast	, of <u>2000</u> Second Avenue,
Detroit, Michigan, being duly sworn depos	es and says:

THAT, he is a surveyor duly registered under the laws of the State of Michigan.

Deponent further states that on behalf of The Detroit Edison Company, the center line of said easement, as in said grant provided, was surveyed and established on the <u>lst</u> ______, 19 <u>60</u>. The center line of said easement, as established and surveyed, is as follows:

A straight line running in a northerly and southerly direction across the East 1/2 of the Southwest 1/4 of Section 8, Town 1 North, Range 8 East from a point on the East and West 1/4 line of Section 8, 100.0 feet westerly of the center corner of Section 8, to a point on the South line of Section 8, (12 Mile Road) 100.0 feet westerly of the South 1/4 corner of said Section 8, Novi Township, Oakland County, Michigan.


Further Deponent sayeth not.

Registered Surveyor George R. Keast

Subscribed and sworn to before me this_____ 11th

day of___ October _ .____ A.D. 19_62_ - Acherland Hillia. William W. Sutherland Notary Public,_____Wayne _County, Michigan

My commission expires: May 7, 1965



RECORDED RIGHT OF WAY NO. 18272 R